

Distances

CIRCUIT	CATEGORIE	ETAPE 1			ETAPE 2			ETAPE 3		
		km	m	postes	km	m	postes	km	m	postes
Α	H21E	9,4	275	24	9,5	420	25	9,3	430	26
В	H20E - H21A	8,3	235	20	8,3	375	20	8,2	370	23
С	H20A - H35A - D21E	7,5	205	21	8	320	22	7,6	335	23
D	H45 - D20E	6,3	160	20	6,5	235	19	6,6	215	20
E	H18 - H40	6,7	190	17	6,9	305	19	7,5	285	25
F	H21B - H35B - D20A - D21A - D35A	5	125	17	6,3	195	18	6,1	215	21
G	D18 - D40 - D45	5,1	120	13	5,7	245	18	5,3	240	19
Н	H50 - H55	5,2	150	16	5,6	250	17	5,3	225	21
ı	D21B - D50 - D55	3,9	100	14	4,1	175	13	4,9	210	15
J	D35B - H60+	4,1	95	13	4,7	200	17	4,8	235	17
K	D60+	3,5	100	12	3,9	160	13	4,3	155	14
L	H16	5,8	125	18	5,2	215	18	5,8	255	17
М	H14 - D16	4,5	110	16	4,4	185	17	4,6	17	17
N	D14 - Loisir	3,5	90	15	3,8	160	16	3,2	140	13
0	H12 - D12	2,8	40	9	2,7	80	11	3	95	12
Р	H10 - D10	2,4	35	8	2,5	60	11	2,6	60	9
Jalonné	Jalonné	2,4	30	6	1,8	50	8	2,4	70	26

Number bibs

For all runners. At all stages, the number bib has to be worn on the chest clearly visible and in plain.

Sport Ident

The whole event will be carried out using the SPORTIdent electronic punching system. The registred or

rented SPORIdent Badge should not be changed. If you have to change your SI Badge before the event starts, please inform the organizer.

Pré-start

The way to the pre-start is marked from the finish area.

3 minutes before the start time the start area can be entered. No number will be called.

It is in each runner's own responsability to clear and test its SI Card

Control descriptions

IOF symbols. Printed on the map as well as available 2 minutes before the start time as separatly on paper (self-service).

Map hand out

Self-service 1 minute before start time. It is in each runner's own responsibility to take the map with the correct course imprint.

Start

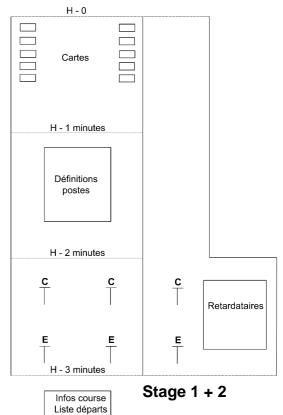
Short compulsory route to the start point (= start on the map). The start point in the terrain is marked with a control post that does not have to be punched.

Late runners

In case of late arrival, report to the separatly marked start. No new start time will be granted in case of own fault.

Maps

The maps are water resistant. There is no plastic necessary.





Course imprint

For all classes on all stages the courses are printed on the map.

Out-of-bound areas

No trepassing at all times. The out-of-bound areas printed on the map are partially marked in the terrain. Any violation will lead to disqualification.

Controls

The punching will be confirmed with an optical and acoustic signal. In case of a missing signal or a missing electronic equipment, you have to punch on the map with the mechanical plier in the box provided and give the map to the finish crew.

Drinks

No drinks available in the forest.

Finish

On the finish line you have to punch any one of the finish controls (finish time). The badges will be read out in the tent after the finish. There, you will also get a printout of your individual split times. Rented badges will have to be returned during the read-out procedure after the 3rd stage. Each runner who does not finish the competition has to report this to the finish tent. If the runner is not able to do that himself, someone else has to report it.

Collection of the map

The maps will not be collected after the finish. Play fair!

Stage results

Instant result lists at the finish area.

Official stage results and overall results in the competition center.

Pricegiving ceremony

Pricegiving ceremony for winners of stages 1 and 2 on Sunday 8 april at 13:30 on competition area of stage 2.

Overall pricegiving ceremony for the best three runners of the overall results on Monday starting from 11:00.

Overall results

The overall results is established by adding the running times of the 3 stages.

Complaints

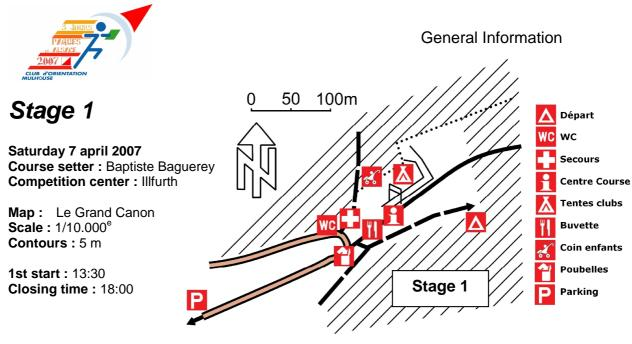
Only written. No later than half an hour after closing time of the finish.

Toilets

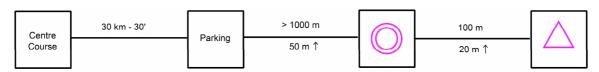
At the competition center. There are toilets at the parking of stages 2 and 3.

First aid

In the finish area.



Road signs: in Illfurth on the road D18i coming from Spechbach le Bas or Froeningen.



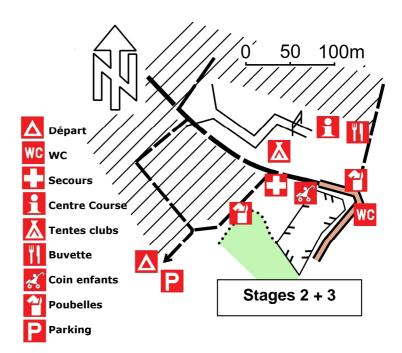
Stage 2

Sunday 8 april 2007

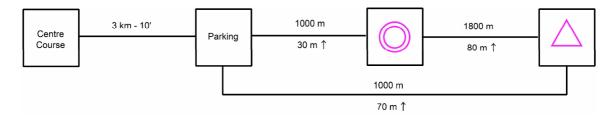
Course setter : Gilles Haury Competition center : Uffholtz

Map : Eichwald Scale : 1/10.000^e Contours : 5 m

1st start: 9:30 **Closing time**: 14:30



Rad signs: in Steinbach coming from Cernay.



Roads

During the 2nd stage, some courses will cross several roads where you could find a lot of cars on sunny weather. Please respect the highway code and pay attention when crossing those roads. At no moment you will have priority.



Stage 3

Monday 9 april 2007

Course setter : Pierre Schamberger

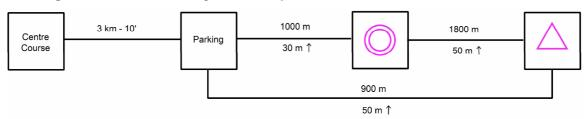
Competition center : Uffholtz

Map : Le Hirnelestein Scale : 1/10.000^e Contours : 5 m

1st start: 9h 30 Closing time: 14h30

Road signs: in Steinbach coming from Cernay.

Like stage 2



Chasing start

Chasing start according to the overall results after stage 2 for all classes excepting H16, D16, H18, D18 (selection race for French runners) and Jalonné. These classes are also includes in the chasing start system.

The runner leading the overall results after stage 2 starts first. Each competitior with less than 30 minutes delay after the first of his class will start with that delay. Runners with more than 30 minutes delay will start 31 minutes after the first with one minute interval and in the order of the provisional ranking. Competitiors which have not finished each race will start at last of their class.

Start lists for the thirsd stage will be published on Sunday evening at the competition center and will be displayed on the event ceneter and start on Monday.

The 5 first runners of each class will wear a second number bib which has to be taken at start on self-service.

The 3rd day, runners have to be at start 10 minutes before their start time.

Estimated start time of 1st runners of each classes (subject to modification)

Catégorie	D	Н
10	10h05	10h40
12	10h00	10h35
14	10h30	10h25
20E	10h40	10h45
20A	10h20	9h30
21E	10h30	10h10
21A	10h05	9h30
21B	10h45	9h45
35A	10h35	9h55
35B	10h35	9h30
40	10h30	10h30
45	11h00	9h40
50	9h35	9h45
55	10h10	10h40
60 et +	10h15	9h35



Competition Center

Foyer Saint Erasme Uffholtz

Follow road signs from road N83.

Tél:+33 (0)681 040 442

Opening hours

Friday:

13:00 – 21:00 in Uffholtz Saturday:

9:00 – 10:30 in Uffholtz 12:00 – 17:00 finish area Sunday:

8:00 – 16:00 finish area Monday:

8:00 - 16:00 finish area

